

## Mickleover Primary School – Geography Knowledge Organiser

Title: Mapping Skills

## Year Group: 4

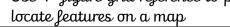
Term: Spring

Vocabulary you will know	
Aerial view	The term aerial view can refer to any view from a great height or directly from above.
Plan view	The appearance of an object from above.
Side View	The appearance of an object from the side.
Symbols	A simple drawing that represents another meaning.
Key	A collection of signs and symbols and their meanings.
Orientate	To move a map or plan in accordance to the points of a compass.
Human Jeatures	A part of the landscape which has been created by human activity.
Scale	The relationship between a map and distance on the ground.
Physical features	A part of the landscape which has been created by natural means.
Ordnance Survey	The national mapping agency for Great Britain.
Grid reference	A system of lines and numbers used to polt a location on a map

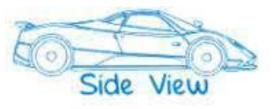


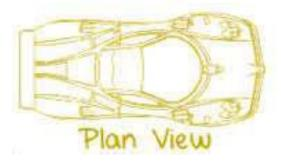
## Key Learning

- Make simple plans √
- Identify objects from plan views and maps  $\checkmark$
- Recognise places from aerial photographs
- Compare maps of different scales  $\checkmark$
- Compare aerial photographs with maps
- Understand what human and physical  $\checkmark$ geography is
- $\checkmark$  Explore physical and human geography of the local area
- Use electronic mapping resources  $\checkmark$
- Use Ordnance Survey symbols and keys  $\checkmark$
- Use 4- figure grid reference to plot and  $\checkmark$









## **S**UCCESSFUL